























Levy County

LEGEND

-  County Road
-  State Road
-  US Highway
-  Municipal Service District
-  Parcel Lines (all)
-  Railroad
-  Spring Protection Zone
-  Rural Commercial Node
-  NR: Natural Reservation
-  F/RR: Forestry/Rural Residential (1/20 ac)
-  A/RR: Agricultural/Rural Residential (1/10 ac)
-  RR: Rural Residential (1/3 ac)
-  ULDR: Urban Low Density Residential (1/1 ac)
-  UMDR: Urban Medium Density Residential (5/1 ac)
-  UHDR: Urban High Density Residential (12/1 ac)
-  C: Commercial
-  I: Industrial
-  CON: Conservation
-  PF: Public & Institutional Facility
-  REC: Recreation
-  Municipal
-  HR: Historic Resources

